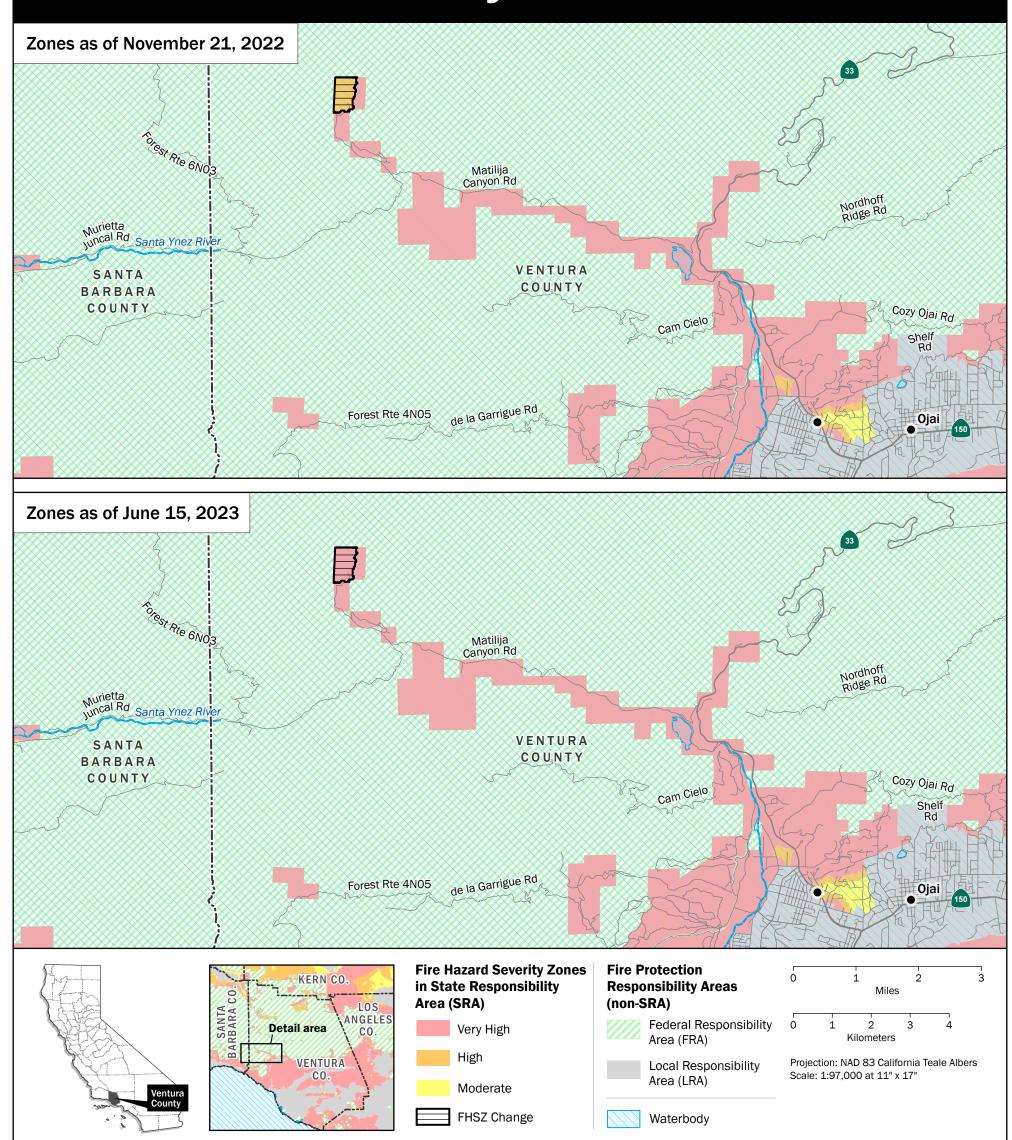


# **State Responsibility Area Fire Hazard Severity Zones**

June 15, 2023



Public Resources Code 4201-4204 directs the California Department of Forestry and Fire Protection (CAL FIRE) to map fire hazard within State Responsibility Areas (SRA) based on fuel loading, slope, fire weather, and other relevant factors present, including areas where winds have been identified by the department as a major cause of wildfire spread. These zones, referred to as Fire Hazard Severity Zones (FHSZ), classify a wildland zone as Moderate, High, or Very High fire hazard based on the average hazard across the area included in the zone. This map represents specific changes made to the November 21, 2022, regulatory map from comments received during the public comment period from December 16, 2022, to April 4, 2023.

Access PDF versions of the maps at https://osfm.fire.ca.gov/fhsz-maps. For more information, please visit the Frequently Asked Questions document for the 2023 Fire Hazard Severity Zones at https://osfm.fire.ca.gov/fhsz or scan the QR code at right. If you have further questions, please call 916-633-7655 or email FHSZcomments@fire.ca.gov.

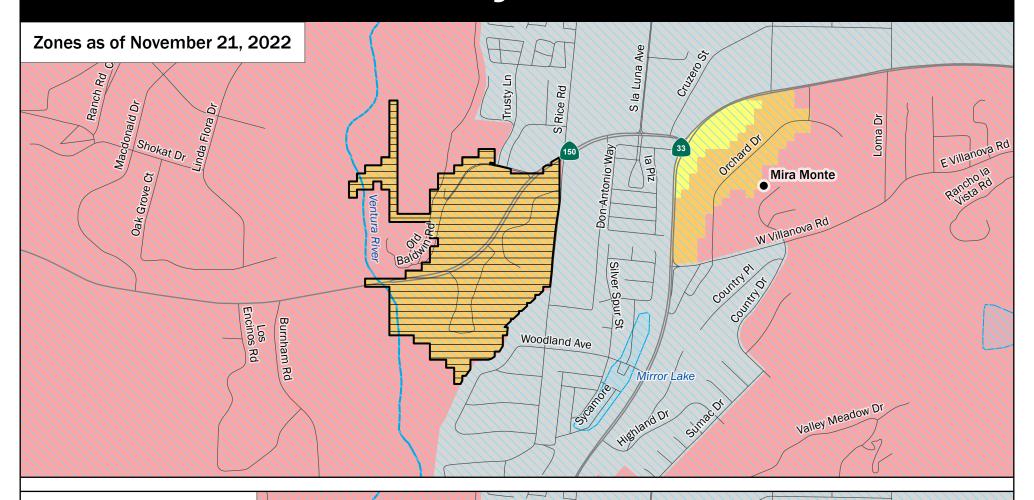


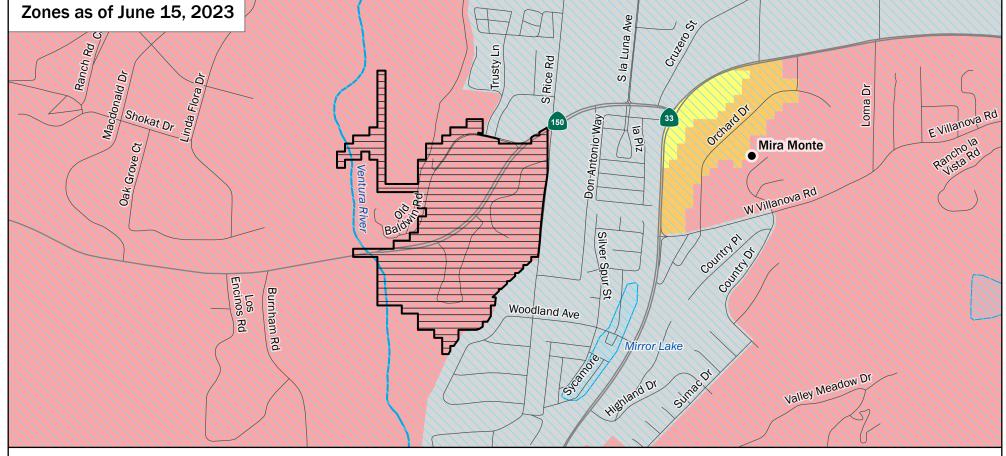
Scan or click the QR code for more information and to visit the interactive FHSZ viewer.



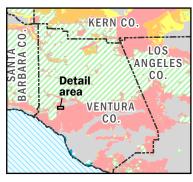
# **State Responsibility Area Fire Hazard Severity Zones**

June 15, 2023









### Fire Hazard Severity Zones in State Responsibility Area (SRA)

FHSZ Change

Very High

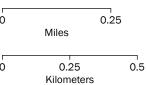
High Moderate

#### Fire Protection Responsibility Areas (non-SRA)

Federal Responsibility Area (FRA)

Local Responsibility Area (LRA)





Projection: NAD 83 California Teale Albers Scale: 1:14,000 at 11" x 17"

Public Resources Code 4201-4204 directs the California Department of Forestry and Fire Protection (CAL FIRE) to map fire hazard within State Responsibility Areas (SRA) based on fuel loading, slope, fire weather, and other relevant factors present, including areas where winds have been identified by the department as a major cause of wildfire spread. These zones, referred to as Fire Hazard Severity Zones (FHSZ), classify a wildland zone as Moderate, High, or Very High fire hazard based on the average hazard across the area included in the zone. This map represents specific changes made to the November 21, 2022, regulatory map from comments received during the public comment period from December 16, 2022, to April 4, 2023.

Access PDF versions of the maps at https://osfm.fire.ca.gov/fhsz-maps. For more information, please visit the Frequently Asked Questions document for the 2023 Fire Hazard Severity Zones at https://osfm.fire.ca.gov/fhsz or scan the QR code at right. If you have further questions, please call 916-633-7655 or email FHSZcomments@fire.ca.gov.

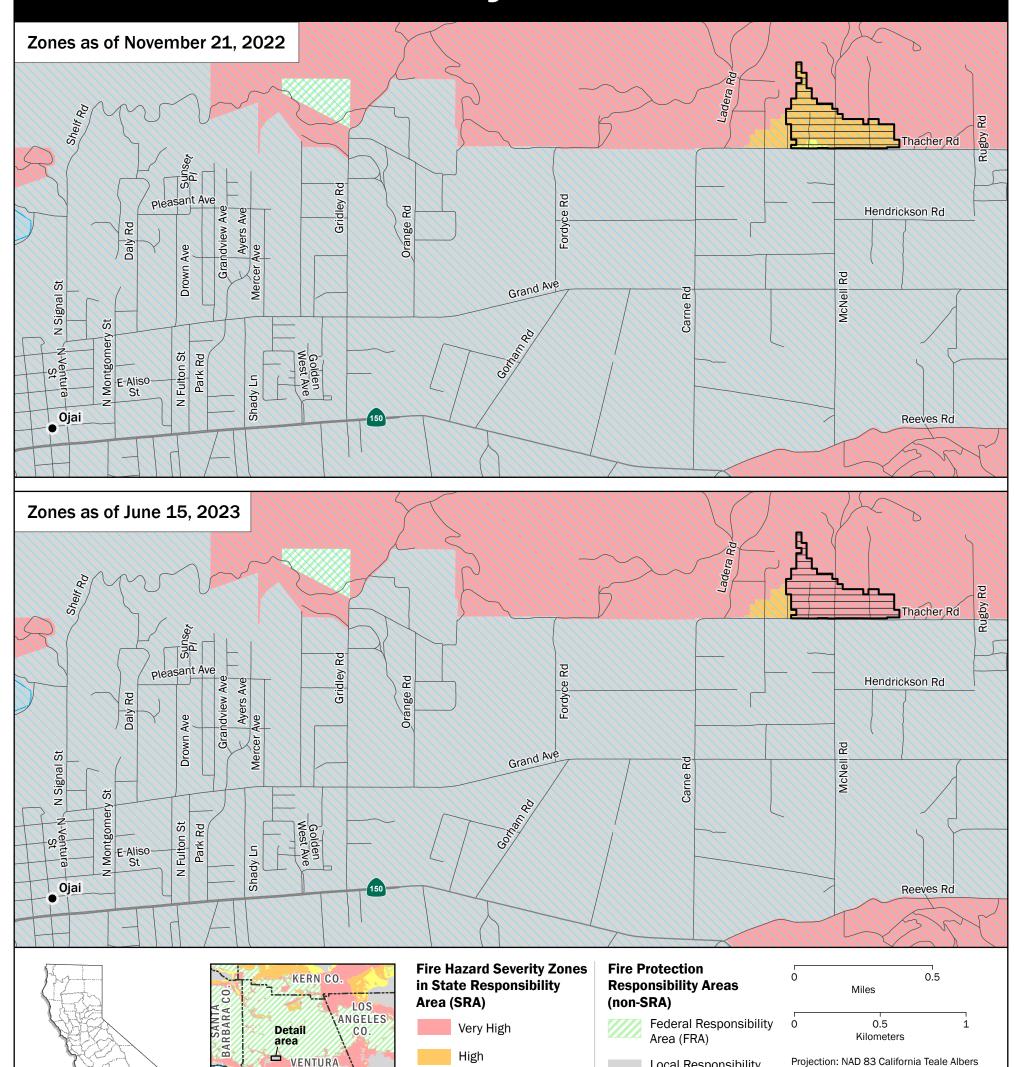


Scan or click the QR code for more information and to visit the interactive FHSZ viewer.



### **State Responsibility Area** Fire Hazard Severity Zones

June 15, 2023



Public Resources Code 4201-4204 directs the California Department of Forestry and Fire Protection (CAL FIRE) to map fire hazard within State Responsibility Areas (SRA) based on fuel loading, slope, fire weather, and other relevant factors present, including areas where winds have been identified by the department as a major cause of wildfire spread. These zones, referred to as Fire Hazard Severity Zones (FHSZ), classify a wildland zone as Moderate, High, or Very High fire hazard based on the average hazard across the area included in the zone. This map represents specific changes made to the November 21, 2022, regulatory map from comments received during the public comment period from December 16, 2022, to April 4, 2023,

Moderate

FHSZ Change

Access PDF versions of the maps at https://osfm.fire.ca.gov/fhsz-maps. For more information, please visit the Frequently Asked Questions document for the 2023 Fire Hazard Severity Zones at https://osfm.fire.ca.gov/fhsz or scan the QR code at right. If you have further questions, please call 916-633-7655 or email FHSZcomments@fire.ca.gov.

CO



Data Sources:

Scan or click the **QR** code for more information and to visit the interactive **FHSZ** viewer.

Scale: 1:22.000 at 11" x 17"

Local Responsibility

Area (LRA)

Waterbody